New perspectives on the Sertorian War in northeastern Hispania: archaeological surveys of the Roman camps of the lower River Ebro

Jaume Noguera¹, Pau Valdés², and Eduard Ble³

¹Departament d'Historia i Arqueologia, Universitat de Barcelona <noguera@ub.edu> ²Institut d'Arqueologia, Universitat de Barcelona <pauvm84@hotmail.com> ³Institut d'Arqueologia, Universitat de Barcelona <eble@ub.edu>

Abstract: In recent decades, conflict archaeology has renewed study of the Roman Republican military, with Hispania as one of the most prolific areas of research. Following this trend, since 2006 the University of Barcelona has conducted archaeological investigations at several sites in the lower Ebro basin. When no structures or archaeological layers remained in situ, surface survey became a key methodology. Based on the artifacts retrieved during surface survey, this article identifies four new military establishments dated to the first half of the 1st c. BCE and reinterprets the campaigns of the Sertorian War in northeastern Spain.

Keywords: conflict archaeology, Sertorian War, Roman camps, Republican coinage, weaponry, military equipment

This article presents the results of our recent research into the Sertorian War (82–72 BCE) as part of a series of projects aimed at locating, analyzing, and contextualizing the archaeological evidence linked to different periods of conflict in northeastern Hispania during the Republican period.¹ Since 2006, we have systematically surveyed many archaeological sites in the lower Ebro basin area and their different military occupations related to the Second Punic War, as well as the indigenous rebellions from the beginning of the 2nd c. BCE and the Sertorian War. While the first two conflicts have been discussed in previous publications, the results pertaining to the Sertorian War appear here.² After summarizing the historical knowledge of the Sertorian War gleaned from the written sources and the most recent archaeological data from Hispania, we discuss the methodology applied during our archaeological research. Then we present the newly studied archaeological sites and their finds, before contextualizing our research within the broader archaeological corpus from northeastern Hispania and linking most of the archaeological evidence to a specific historical campaign.

Historical context

The Sertorian War was a secondary theater of the First Roman Civil War, involving a confrontation in Hispania between the populares, under the command of Quintus

¹ Quadrennial projects of the Catalan Regional Government Department of Culture 2014–17 (2014/100775) and 2018–21 (CLT009-18-00031), *War and conflict in the northeast of the Iberian Peninsula in the Roman Republican period (3rd–1st c. BCE)*. See Noguera, Principal, and Ñaco 2013 for the state of the question.

² In relation to the Second Punic War: Noguera and Tarradell 2009; Noguera 2012; Noguera, Ble, and Valdés 2013. First indigenous rebellions: Noguera et al. 2014. Noguera et al. 2018 provides a synthesis of the results, including the Sertorian conflict and the civil war between the followers of Pompey and Caesar.

[©] The Author(s), 2022. Published by Cambridge University Press. This is an Open Access article, distributed under the terms of the Creative Commons Attribution licence (https://creativecommons.org/licenses/by/4.0/), which permits unrestricted re-use, distribution, and reproduction in any medium, provided the original work is properly cited.

Sertorius, and the optimates, who sent several armies to oppose him.³ It was a particularly bloody war. In the words that Sallust placed in the mouth of Pompey in a letter addressed to the Senate, "Hither Spain, so far as it is not in the possession of the enemy, either we or Sertorius have devastated to the point of ruin, except for the coast towns, so that it is actually an expense and a burden to us."⁴ Unlike the Second Punic War, which was mainly fought in open-field combat between large armies (at Cissa, Hibera, Baecula, Ilipa, etc.), the confrontations between Sertorius and the different commanders of the optimates were characterized above all by assaults and sieges of towns that habitually ended with them being burned to the ground or destroyed, and with severe punishments meted out to the populations.⁵ The remarkable mobility of the Sertorian forces was complemented by attempts to control the territory, with the aim of sustaining the troops. This strategy also had a major impact on the optimates' forces. The distance and lack of support from the Senate obliged them to depend on local supplies. Each of Sertorius's successes wore down their resources. It is no surprise therefore that Pompey bemoaned the cost to his forces of holding the coastal towns, one of the few points via which he was able to receive provisions, as well as the important logistical role played by Gallia Transalpina, as we will discuss below.

Quite a few historical sources tell us about the conflict, although they also present certain problems, such as their discontinuity in time, a lack of geographical precision, and the existence of different historiographical trends.⁶ To these we add the great influence of the interpretive tradition of Adolf Schulten, one of the researchers who has most influenced the analysis of the written sources referring to Hispania, sometimes erroneously.⁷ Fortunately, archaeological developments, such as those presented here, can help nuance or even reinterpret aspects of the conflict.⁸

Quintus Sertorius, who belonged to Marius's and Cinna's faction, was sent to Hispania as proconsul in 83 BCE to establish a base for the populares. However, Sulla sent an army

³ A general assessment of the figure of Sertorius can be found in Ñaco and Principal 2018.

⁴ Sall. Hist. 2.98M: Hispaniam citeriorem, quae non ab hostibus tenetur, nos aut Sertorius ad internecionem vastavimus, praeter maritumas civitatis: ultro nobis sumptui onerique sunt (transl. Ramsey 2015, 195).

⁵ For example, the Sertorian defeat in Valentia (Sall. *Hist.* 2.97.6; Plut. *Pomp.* 18) and the subsequent cruel treatment of the prisoners (Ribera and Calvo 1995); the sieges of Calagurris (Sall. *Hist.* 3.86), from which inscribed ballista projectiles have been found (Cinca et al. 2003); or the exceptionally well-preserved destruction levels of Libisosa (Uroz Rodríguez and Uroz Sáez 2014). In the case of the territory of the Vaccaei, a region in the central Duero basin that supported Sertorius, half the towns disappeared after the Sertorian War (Sacristán 2011, 214). For its part, the Ebro zone similarly reflects a generalized panorama of destruction and abandonment (Salinas 2014b, 30–32).

⁶ The most comprehensive accounts are those of Plutarch and Appian. The former focuses on moral aspects in the way he describes the thematic rather than the chronological structure in the *Parallel Lives* of Sertorius and Pompey. Appian narrates part of the events in two books. In the *Bella Civilia* 1, he deals with the conflict in Hispania, although his description is secondary to that of the war in Italy. Even more concise is the mention in the *Iberikē*. Finally, we have fragmentary reports by various authors such as Livy in his *Periochae*, Frontinus in his *Stratagema*, and Sallust in his *Historiae*. See Neira 1986, 189–90; Salinas 2014b, 23.

⁷ Schulten 1937; Schulten 1949. An example of his errors is the imprecise location of the town of Lauro to the south of the River Ebro (Spann 1997, 605–6; Noguera forthcoming).

⁸ A general overview of the most recent research and state of the art can be found in Sala and Moratalla 2014 and Morillo and Sala 2019.

under the command of G. Annius Luscus that managed to drive him out of Hispania in 82 BCE.⁹ After a brief African expedition, Sertorius returned two years later and was able to defeat various optimate armies in the south of the Iberian Peninsula.¹⁰ In 79 BCE, Sulla again sent two legions to Hispania Ulterior, now under the command of the proconsul Q. Caecilius Metellus Pius. However, Metellus remained practically isolated beyond the River Annas (the present-day Guadiana) and could do nothing to avoid the continual defeats of the optimates.¹¹ In that same year, Sertorius's legate, L. Hirtuleius, vanquished M. Domitius Calvinus, proconsul of Hispania Citerior, in the Tajo valley; and in 78 BCE, in the Ebro valley, he defeated L. Manlius, proconsul of Gallia Transalpina, who had come to the aid of Metellus.¹²

At that time Sertorius was at the height of his power in Hispania. In 77 BCE he ordered Hirtuleius to detain Metellus in the southeast while he marched toward the Ebro valley, following the natural corridor formed by the rivers Henares and Jalón through Celtiberia (Fig. 1).¹³ He conquered the towns of Caraca and Contrebia and reached the River Ebro, where he set up camp at Castra Aelia.¹⁴ Between 77 and 76 BCE, he deployed an intensive military and diplomatic campaign to control the main towns in the center and northeast of the Iberian Peninsula.¹⁵ He also received reinforcements with the arrival of M. Perperna Vento and 20,000 legionaries.

Faced with the magnitude of the defeats and difficulties in Hispania, in 77 BCE the Roman Senate sent a large army under the command of Pompey that opened a way through Gallia Transalpina and crossed the Pyrenees in early 76 BCE. In the first confrontation in that same year, Sertorius defeated Pompey near the town of Lauro.¹⁶ In the following year, however, the optimates managed to break the Sertorian military deployment.¹⁷ In the south Metellus defeated Hirtuleius, while Pompey was able to cross the River Ebro and

⁹ Plut. Sert. 7.1–4. The destruction levels attested at Monteró (Camarasa, la Noguera), a castellum, are related to this event (Principal et al. 2015, 314). Also, in the surroundings of the Via Heraklea, several *turres* have been associated with the Sertorian defense against Luscus (Padrós 2016, 391).

¹⁰ Plut. Sert. 12.3–6.

¹¹ The most notable archaeological remains related to the initial phase of the Sertorian War come from the Cáceres el Viejo (Cáceres) encampment (Ulbert 1984) and the nearly 2,000 sling bullets found at Azuaga (Córdoba) (Stylow 2005), some of them bearing the inscription Q(uintus) M(etellus) (Díaz Ariño 2005).

¹² The movements of Manlius's army are unclear (see Amela 2016, 30, for the different hypotheses). On the other hand, an assemblage of sling bullets found in France has been related to Manlius's retreat, although today most scholars reject that attribution (Stiebel 1997, 303).

¹³ García Morá 1991, 112.

¹⁴ Livy, *Per.* 91.22.8. Current common opinion is that it should be identified with the archaeological site of La Cabañeta (Ferreruela and Mínguez 2006).

¹⁵ Armendáriz 2008 provides a general overview of all the sites related to the Sertorian conflict in the area of modern Navarra.

¹⁶ Plut. Sert. 18.5–11.

¹⁷ There are several sites that can be related to the conflict in the area surrounding Tarraco. The Puigpelat castellum was occupied in 80–70 BCE (Díaz and Ramírez 2015). Also remarkable are the cases of Olérdola (Molist 2014, 246) and Costa de la Serra (with excavations in progress by the Catalan Institute of Classical Archaeology). In all three instances the sites seem to have been involved in the protection of Tarraco and its communications, although it is not possible to ascertain their role in the conflict.

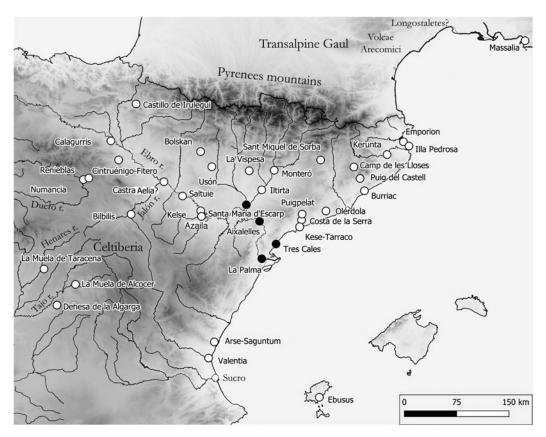


Fig. 1. Map of the northeastern Iberian Peninsula, showing the locations of the place names cited in the text. (Map by the authors.)

defeat Perperna near Valentia.¹⁸ Sertorius went to Perperna's aid and attempted to counteract these setbacks with battles at Sucro and Mogontian.¹⁹ Nevertheless, from that time on, the Mediterranean coast and the northeast were to a large extent controlled by the senatorial troops, who subsequently focused their attention on the Ebro and Duero river valleys, the last redoubts of Sertorius's followers.²⁰ By 74 BCE, the Sertorian faction's ability to react was diminished and they were unable to face the two optimate armies simultaneously. Metellus took important towns such as Bilbilis and Segobriga, while Pompey was defeated by Sertorius at Pallantia and forced to retreat from Calagurris.²¹ These combats weakened

¹⁸ Although the campaign in this area was brief, several sites show the consequences of the conflict. Valentia (Ribera and Calvo 1995) and Libisosa (Uroz and Uroz 2014) were destroyed at this time. Several oppida have also been linked to the defense of Dianum by the Sertorians (Sala, Moratalla, and Abad 2014). Finally, the encampment of La Vila Joiosa has been related to C. Memmius's action in the area (Espinosa et al. 2014).

¹⁹ Sucro: Plut. Sert. 19.2–3; Plut. Pomp. 19.2. Mogontian: App. B Civ. 1.110.

²⁰ Several sites show destruction levels related to this time. The best documented is Cabezo de Alcalá (Azaila, Teruel), where recent surveys have located the Roman siege camp and evidence of the assault (Romeo 2021).

²¹ Metellus's capture of Bilbilis and Segobriga: App. *B Civ.* 1.112; Strabo 3.4.13c; Sall. *Hist* 2.70, 3.45M. Pompey's defeat and retreat: App. *B Civ.* 1.112; Sall. *Hist.* 3.46M; Frontin. *Str.* 2.11.2. The siege of Calagurris is mostly attested through the numerous artillery projectiles

the Sertorians, who were condemned to failure after the betrayal and assassination of Sertorius himself in the year 72 BCE. Perperna was finally defeated by Pompey, thus sealing the fate of the populares faction in Hispania.²² The last Sertorian redoubts were conquered that year.

The contribution of archaeological surveys

From a methodological point of view, our project can be framed within the field of conflict archaeology, which involves above all the study of temporary military sites (marching camps, battlefields, and siegeworks).²³ The importance of conflict archaeology for the Roman period is confirmed by the study of battlefields such as the Teutoburg Forest (Kalkriese), Baecula (Santo Tomé), and Harzhorn (Northeim), as well as the marching camps at Lautagne (Valence), and siegeworks such as those at Alesia and Burnswark Hill.²⁴ These examples show how much information can be obtained with just surface surveys when a high volume of artifacts is found, even if they are not in their primary position. The distribution and concentration of weaponry, military equipment, coinage, and pottery is sufficient to reconstruct the different stages of these historical episodes (troop movements, firing of weapons, close combat, and subsequent looting). At the same time, the intensive analysis of aerial photography and remote sensing (especially LIDAR) in unplowed areas has uncovered tens of new temporary camps (some of them not yet confirmed by archaeological excavation) from the Gallic Wars and the Cantabrian Wars, or from different expeditions beyond the German limes or Hadrian's Wall and the Antonine Wall.²⁵ In these cases, even with scarce archaeological data, the density of sites and the regular distances between them allow a detailed reconstruction of entire campaigns.

The research presented here combines systematic visual surveys, metal detector surveys, aerial photography, and geophysical surveys. All the archaeological traces detected were checked afterward with sondages, and the resulting data were finally integrated with a geographic information system.²⁶ Specific methods will be noted in detail in the description of each site, but the starting point was usually vertical and oblique aerial photographs, using first balloons and later drones. The aim was to detect possible differences in vegetation growth or changes in the coloration of the terrain that could suggest the presence of structures in the subsoil, mainly ditches and pits, some of the most common and best-documented defensive structures in the camps. LIDAR images were also studied for the same purpose.

This was followed by fieldwalking using a previously configured surveying grid with sampling units of 10×30 m. We consider such relatively large surface areas optimal for

documented; especially relevant are the two that have an inscription on them, one referring to Castra Marcia and the other to Lepidus (Cinca et al. 2003).

²² Plut. Pomp. 20.4–6.

²³ Pollard and Banks 2005; Fernández-Götz and Roymans 2018.

²⁴ Teutoburg Forest: Rost 2007; Baecula: Bellón et al. 2016; Harzhorn: Berger et al. 2010; Lautagne: Feugère et al. 2020; Alesia: Reddé and von Schnurbein 2001; Burnswark Hill: Reid and Nicholson 2019.

²⁵ Cantabrian Wars: Peralta Labrador et al. 2019. Antonine Wall: Jones 2009.

²⁶ A more detailed analysis of the methodology can be found in Noguera et al. 2015 and Noguera et al. 2021.

the recovery of finds at Roman military settlements because these are usually characterized by a low density of pottery but a very high dispersion index. The surveying was intensive, with a separation of 1 m between the fieldwalkers. Subsequently, geophysical surveys were carried out in places with a greater potential for locating structures in the subsoil (as suggested by aerial photography or the density of surface pottery finds), including electrical resistivity tomography, magnetic surveys, and ground-penetrating radar. In general, the results were insignificant, although small test pits were dug (ca. 2×2 m) at places where anomalies were detected. None of these sondages provided positive results, but they were useful for verifying the stratigraphy of the settlement and confirming that in most cases we were dealing with contexts that had been much altered by modern farming.

In the absence of results, where possible we opted for the controlled removal of the topsoil in layers of less than 10 cm using a motor grader, allowing us to survey large areas quickly, safely, and efficiently. Thanks to this lowering of the surface level we accessed deeper layers not so affected by modern rubbish and clandestine metal detectorists, and were able to recover a large number of metallic finds, the vast majority (as we will see) clearly related to Roman-period military occupations. All these metallic objects were georeferenced by GPS and subsequently loaded into a geographic information system to manage aspects such as the distribution of the different objects by their chronology, type, functionality, etc.

The landscape of the lower Ebro basin has been greatly transformed in modern times by extensive agriculture, the construction of infrastructure (roads, railways), and recent conflicts such as the Spanish Civil War. This explains why neither the aerial photography nor the excavations have documented any archaeological structures.²⁷ Additionally, the continuous occupation in some areas makes it difficult to assign some of the artifacts (weaponry and military equipment) to a particular episode or conflict. Nevertheless, the number of datable artifacts collected is so large (especially coins, but also pottery and inscribed slingshots) that it is possible to reconstruct the diachronic evolution of the sites. Therefore, even without structural remains or archaeological contexts, we are able to determine occupation and abandonment phases and even to define the approximate area of the different settlements with a high degree of certainty.

The archaeological surveys carried out as part of the research project have yielded a very particular type of evidence resulting from the concentration of troops involved in a campaign. This type of military activity normally does not leave any built structures but does generate a large number of artifacts on the surface.²⁸ Their systematic recovery and meticulous georeferencing minimize, to a certain extent, one of the main challenges of this type of archaeological evidence: the lack of stratigraphic contexts. A well-georeferenced archaeological record allows us to characterize an archaeological site and define its chronology with a precision that could appear implausible based on the surface remains.

Nevertheless, we have to take into account that a superposition of occupation phases is documented at most of the studied archaeological sites, leading to a margin of uncertainty when dating or attributing certain artifacts to a specific military conflict. This is particularly significant in the case of finds without a well-defined chronology through seriation,

²⁷ Noguera et al. 2015.

²⁸ Noguera et al. 2015; Noguera et al. 2018.

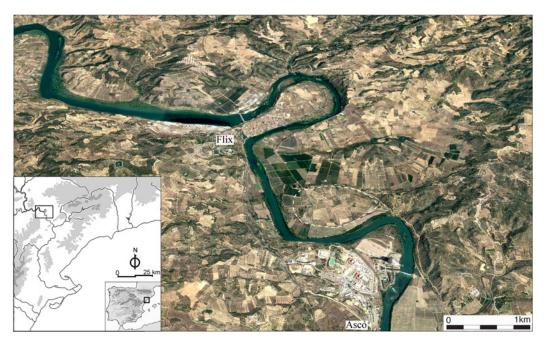


Fig. 2. View from the south of the River Ebro meanders in the Les Aixalelles area and the situation of the archaeological site. (Photo: Google Earth, earth.google.com/web/.)

including throwing weapons, arrowheads, and slingshot projectiles, as well as items of clothing and footwear such as buttons or hobnails.

New archaeological evidence

To date we have identified four sites with archaeological evidence related to the presence of troops during the Sertorian War: Les Aixalelles (Ascó), La Palma (L'Aldea), Les Tres Cales (L'Ametlla de Mar), and Santa Maria d'Escarp (Massalcoreig), the first three in the province of Tarragona and the fourth in the province of Lleida.

Les Aixalelles (Ascó, Tarragona)

The archaeological site, investigated in 2012–13 and 2016, is located on the left bank of the Ebro, near a large meander in the river, where its course widens and slows down to offer a natural ford. It covers a completely flat area of some 70 ha that is protected to the north by a series of small elevations (Fig. 2).

Following aerial photography, a total area of 4.15 ha was intensively surveyed. In total, 1,497 pottery sherds were found, the vast majority Roman tableware and amphorae from the 1st and 2nd c. CE. Only three fragments of Campanian ware from the 2nd–1st c. BCE were found. Extensive surveying with metal detectors was carried out over an area of some 15 ha, at times facilitated by the plowing for crop rotation, which led to an exponential increase in the number of metal finds. The finds were concentrated in the plots closest to the River Ebro, but no specific distribution pattern could be identified. Geophysical surveying with electrical resistivity tomography and ground-penetrating radar did not provide any significant results and no building remains were found. However, the finds clearly define three periods of occupation: the passage of Carthaginian troops during the

Second Punic War,²⁹ a military occupation during the Sertorian War, and, finally, the installation of a farming settlement in the Imperial Roman period.

The fieldwalking survey results allowed us to rule out stable occupation prior to the Roman agricultural exploitation, which began around the early 1st c. CE, as practically no Iberian pottery or 3rd- to 1st-c. BCE Italic imports were found. No tableware or transportation and storage pottery were found, as would have been expected in a campaign or marching camp. Therefore, the site appears to have been a temporary occupation, probably linked to controlling crossing points across the Ebro.

Regarding material related to the Sertorian military settlement, we can highlight the scattered finds of 14 lead sling bullets, 4 of them inscribed. Two bear the inscription *Q.SERTORI / PROCOS* on one side and the fasces symbol on the other, one the inscriptions *Q.SERTO / PROCOS* and *VERITAS*, and the last *Q.SERTORI / PROCOS* and the *gubernaculum* symbol (Fig. 3.1–4).

Other types of weaponry include six bi-pyramidal iron arrowheads (commonly known as darts) (Fig. 3.5–10). These have been interpreted as simply crafted arrowheads and are also found in other Republican-period conflict contexts, such as Baecula, Renieblas, the siege camps around Numantia, and La Cabeza del Cid.³⁰ In addition, we documented five bronze arrowheads belonging to a local tradition: two barbed and tanged Type B1, two Type C1 with a simple tongue, and an undetermined one, possibly belonging to Group C as defined by Ruiz Zapatero (Fig. 3.12–16).³¹ Further military equipment is represented by 46 iron hobnails or clavi caligarii (Fig. 3.17–48), plus two more made of bronze, and a triangular button-and-loop fastener (Fig. 3.11).

Finally, the loss of 21 coins can be dated to the Sertorian conflict.³² Three are Roman, specifically a denarius of M. Papirius Carbo dated 121 BCE (RRC 276/1), a quinarius of T. Cloulius from 98 BCE (RRC 332/1c), and a denarius of Caius Annius Luscus and Lucius Fabius Hispaniensis from 82–81 BCE (RRC 366/1) (Fig. 4.1–2).³³ However, the vast majority of the coins are indigenous asses: five from Kese, five from Iltirta, two from Bolskan, two from Kelse, one from Saltuie, and two that have yet to be determined (Fig. 4.3–5). There is also a Greek bronze coin from Leucas (Akarnania) dated after 167 BCE.

La Palma (L'Aldea, Tarragona)

The La Palma archaeological site occupies one of the last fluvial terraces on the left bank of the Ebro before the river flows into the Mediterranean (Fig. 5). It covers an easily defensible area of some 30 ha, with a water supply and areas suitable for docking ships. It had an excellent strategic position, as all the overland communication routes that followed the coast, including the ancient Via Heraklea,³⁴ had to pass near the site, and it also controlled access to the River Ebro on this navigable stretch.

²⁹ Noguera et al. 2020, 45–46.

³⁰ Luik 2010, 69; Bellón et al. 2016, 92; Cerdeño and Gamo 2016, 177.

³¹ Ruiz Zapatero 1985, 930–37.

³² A detailed list of all the coinage from the 2nd and 1st c. BCE can be found in the Supplementary Materials.

³³ Coin numbers are taken from Crawford 1974.

³⁴ In relation to this denomination and the existence of a road predating the Roman period, see Járrega 2019, 145.




Fig. 3. Finds from the Les Aixalelles archaeological site: 1–4. Sertorian glandes inscriptae; 5–10. Bi-pyramidal iron arrowheads; 11. Button with triangular loop; 12–16. Local-tradition bronze arrowheads; 17–48. Clavi caligarii. (Photos and drawings by the authors.)

The archaeological site was systematically surveyed between 2006 and 2011. La Palma has undergone enormous anthropic alteration. It is crossed by a railway line and a highway, and a motocross circuit and a new housing estate have been built on the site. It has



Fig. 4. Coin finds from the Les Aixalelles archaeological site: 1. Gens Papiria denarius (RRC 276/1); 2. C. Annius Luscus and L. Fabius Hispaniensis lined denarius (RRC 366/1a); 3. Coin from Bolskan (Villaronga and Benages 2011, 1419); 4. Coin from Kelse (Villaronga and Benages 2011, 1482); 5. Coin from Kese (Villaronga and Benages 2011, 1218). Scale 1:1. (Photos by the authors.)

also suffered from continuous looting for more than 20 years, as well as the effects of decades of farming. Therefore, our survey was only able to focus on an area of a little under 7 ha. Aerial photographs were taken during all the campaigns but it was not possible to detect any anomalies. In 2006, a first fieldwalking survey combining two methods was carried out over 5 ha. The first part covered 4 ha with a 10×30 m grid, and the second 1 ha, in which each ceramic sherd was located using a total station. Both methods resulted in a very low pottery density – around 125 sherds per hectare – of which 70% were Greco-Italic amphorae from the late 3rd c. BCE, 25% were Iberian ware, and 5% were indeterminate.³⁵

In the area with the highest pottery density, a geophysical survey (magnetic and ground-penetrating radar) was carried out on 1.5 ha, but with sparse results. Nevertheless, a series of test pits was dug that served to confirm the absence of stratig-raphy, with only a thin layer of soil, often less than 50 cm, covering the natural rock. Finally, during the last campaigns it was decided to carry out a series of controlled removals of topsoil using a motor grader over 5 ha of land. No built structures were identified, but the systematic use of metal detectors made it possible to recover a large number of objects from different periods, the positions of which were recorded using GPS. The results indicate that this was the site of Scipio's Nova Classis camp during the Second Punic War.³⁶ However, some of the finds, a small but significant assemblage, can be related to the presence of Roman military contingents in the early 1st c. BCE.

³⁵ Noguera 2012, 272–75.

³⁶ Noguera 2012, 280–85.

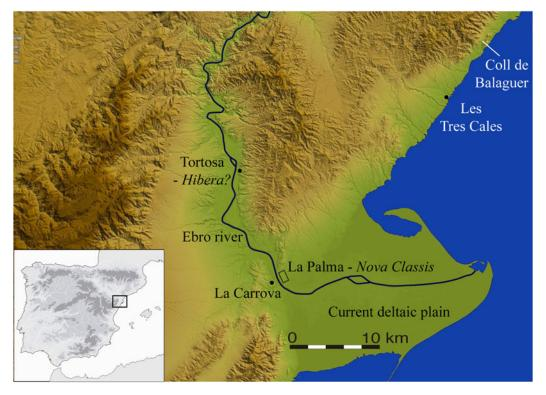


Fig. 5. The area around the mouth of the River Ebro, showing the locations of the La Palma and Les Tres Cales archaeological sites that controlled the coastal routes and the River Ebro crossing. (Map by the authors.)

Some of the surface archaeological finds could be from either the late 3rd c. BCE or the early 1st c. BCE. Thus, for example, judging by their shape and weight, we inferred that the majority of the lead sling bullets were from the Second Punic War, although some of them could have been from a subsequent period.³⁷ The same could be said of the arrowheads of indigenous tradition that were used over a long period, or the *clavi caligarii* from the soles of the Roman footwear. Likewise, some of the La Tène I-type fibulae could be later. Therefore, we will only describe the finds that can be securely dated to the 1st c. BCE. Among the most obvious are an appliqué from the handle of a Piatra Neamț-type jug and another Ornavasso-Ruvo-type appliqué (Fig. 6.24–25); two horizontal *simpula* handles (Fig. 6.22–23), one of the 1A type and another of the 1B type;³⁸ a bowl; and a fragment from the foot of a bronze winged Mercury.

However, it is the numismatic evidence that can provide us with greater chronological precision.³⁹ An assemblage of relatively early Roman bronze coins was identified, specifically an anonymous uncia (RRC 56/7) dating to after 211 BCE that is so worn that we believe it was discarded many years after the Second Punic War. Three asses date between 206 and 158 BCE (RRC 113/2, 159/3, and 194/1) and a triens from 157–156 BCE (RRC 197–198B/3). The other Roman bronze coins are difficult to classify due to their poor condition after

³⁷ Ble 2016, 192–202.

³⁸ Mansel 2000, 200.

³⁹ Noguera and Tarradell 2009, 128–29.

Jaume Noguera et al.



Fig. 6. Archaeological finds from La Palma: 1. Socketed pilum head with pointed shaft prolongation; 2. Socketed pyramidal iron arrowhead; 3–8. Local-tradition bronze arrowheads; 9–20. Clavi caligarii; 21. Button with triangular loop; 22–24. Horizontal simpula handles; 24–25. Ornavasso-Ruvo- and Piatra Neamt-type jug handles; 26. C. Reni denarius (RRC 231/1); 27. M. Herenni denarius (RRC 308/1a); 28. Bolskan denarius (Villaronga and Benages 2011, 1413); 29. As (RRC 159/3); 30. Massalia bronze (PBM 45-2/Mau.110); 31. Bronze divisor from Longostaletes (Villaronga and Benages 2011, 2677?); 32. Volcae Arecomici bronze (VLC-2677). Coins on a scale of 1:1. (Photos and drawings by the authors.)

having been in use and circulation for a long time. However, precisely for that reason, they are firm candidates for having been used in the early 1st c. BCE, as the Roman bronze coins linked to Scipio's camp in the late 3rd c. BCE are exceptionally well preserved. In addition, two denarii date to the late 2nd c. BCE, one of C. Renius (RRC 231/1) from 138 BCE and another of M. Herennius (RRC 308/1) from 108–107 BCE.

Iberian Peninsula mints are represented by Iberian coins from Untikesken, Arse, and two indeterminate asses (one of them, judging by the style of the male head, could be from Arse or Saiti; the other is very worn), together with two denarii from Bolskan. Undoubtedly, some of the 14 bronze coins from Ebusus could also have been discarded during that time, although their prolonged period of emission and deplorable state of preservation make this difficult to confirm. Also attested are a bronze coin from Longostaletes in the Narbonne area, four small bronze pieces from Massalia, and two Volcae Arecomici coins, all dated, with certain difficulties, to between the 2nd c. and middle of the 1st c. BCE (Fig. 6.26–32).⁴⁰

All this evidence allows us to hypothesize the presence of military contingents between 82 and 72 BCE, whether Sertorian or Pompeiian, in this strategic zone at the mouth of the Ebro. In fact, some years ago, on the opposite bank of the river, in the La Carrova area, an early 1st-c. tomb was excavated.⁴¹ It contained Iberian pottery, a Montefortino-type helmet, another handle appliqué from a Piatra Neamț-type jug, small bells (*tintinnabula*), and other finds characteristic of Sertorian conflict contexts.⁴²

Les Tres Cales (L'Ametlla de Mar, Tarragona)

The Les Tres Cales area is 7 km to the south of the Coll de Balaguer, a pass through the mountain spurs that reach down to the sea and which in ancient times was difficult to negotiate (see Fig. 5). A stretch of the Via Augusta was found in its environs, as well as one of the earliest milestones (mid-2nd-c. BCE) found to date on the Iberian Peninsula.⁴³ The archaeological site covers some 25 ha of a maritime terrace situated approximately 10 masl. It is near the Sant Jordi gully, the mouth of which creates a natural port, one of the few in the area that is protected from the hazardous east winds. In the gully bed there is a spring with fresh water, a very scarce resource in this dry, rocky territory.

All these characteristics explain the strategic importance of the site, which, until recent times, was an obligatory stop on the road between Tarraco and the mouth of the River Ebro. In fact, in addition to the military presence during the Republican period, the site was occupied by military contingents in subsequent periods: for example, during the Julio-Claudian era by troops probably involved in the intensive road network reform and improvement program.⁴⁴ The site continued to be occupied by a *mansio* or *mutatio* until the Late Imperial period⁴⁵ and even beyond, to judge by the find of a hoard of

⁴⁰ Depeyrot 1999; Maurel 2016.

⁴¹ Garcia Rubert and Villalbí 2002, 242–45.

⁴² Sala et al. 2014, with examples from the Sertorian coastal guard posts and checkpoints in the area of Cabo de la Nao (Alicante).

⁴³ Járrega 2019, 145–46.

⁴⁴ Noguera 2014, 48.

⁴⁵ Noguera et al. forthcoming. We propose the identification of the establishment situated next to the Sant Jordi gully as the Pinon mansio documented in the *Ravenna Cosmography* (4.42.15).

gold and silver Visigothic coins from the second half of the 6th c. CE.⁴⁶ The first archaeological investigations attested to the military nature of the settlement based on a high percentage of Republican-period amphorae from the Italian peninsula.⁴⁷ Successive surveys motivated by the imminent urban development of the area reached the same conclusion. They detected a higher percentage of amphora sherds (87%) than Italic black gloss ware (13%), while the multiple test trenches dug confirmed that no building remains had been preserved.

As part of our project we undertook two intensive survey campaigns in 2014 and 2015. Owing to the nature of the terrain, aerial photography did not provide any results, and geophysical surveys were ruled out. The archaeological investigation took place in two different areas. The first, covering 5 ha, was a development area where the roads and pavements had already been laid out and several houses were due to be built. Visual surveys had already been conducted and the stratigraphy had been checked with test trenches. Therefore, given the steep, rocky terrain, we focused on surveying with metal detectors and on recovering diagnostic pottery (rims, bases, handles, etc.), recording their exact location with GPS. The second area covered 0.7 ha and was a ravine with a lot of vegetation. As this area had long been inaccessible, the survey of the surface layer yielded significant results. In both areas we proceeded to remove layers of 5-10 cm until we reached the bedrock. In the ravine area, the work was halted when a more compacted stratigraphic level appeared with a higher concentration of rocks and large fragments of tegulae, undoubtedly the remains of a Roman-period building. A total of 2,181 metal and pottery objects were recovered during the surveys, the vast majority dated between the 3rd c. BCE and the 6th c. CE.

Finds dated to the Republican period constitute the second most numerous assemblage on the site, surpassed only by Early Imperial Roman finds. Among the pottery shapes, Dressel 1A and 1B and Lamboglia 2 amphorae predominate. There is also a small percentage of black gloss tableware and Italic cookware, difficult to classify as the finds are very weathered.

In terms of metal objects, of particular note are the 58 lead sling bullets, 2 with Sertorian inscriptions (Fig. 7.1–2). One of the projectiles bears the inscription *Q.SERTORI / PROCOS* on one side and on the other the single letter *V* situated to the left of the field, which we propose corresponds to *VERITAS*, as is common in other Sertorian contexts. Another sling bullet has the inscription ...*TORI* on the far right, while the other face only preserves the end of a legend, ...*DES*, which could stand for *FIDES*, another common inscription.

Documented weaponry includes a shaft with socket and the pyramidal head of a pilum, perhaps from the same weapon (Fig. 8.1 and 3). This type of head is not documented until the last third of the 2nd c. BCE and is particularly common from the 1st c. BCE at archaeological sites such as Valentia and Cáceres el Viejo.⁴⁸ There is also a socketed javelin head with a tip made by prolonging the point of the shaft (Fig. 8.5). Its shape and length of ca. 15.5 cm are similar to examples from other Roman military contexts such as Baecula, Es Soumâa, and Šmihel.⁴⁹ A Quesada Vc-type spear head has a very extensive chronology that does not allow

⁴⁶ Crusafont et al. 2016.

⁴⁷ Martín et al. 1993.

⁴⁸ Valentia: Ribera and Calvo 1995, 33, fig. 15.3. Cáceres el Viejo: Ulbert 1984, 105–8.

⁴⁹ Baecula: Quesada et al. 2015. Es Soumâa: Ulbert 1979. Šmihel: Horvat 1997; Horvat 2002.



Fig. 7. Finds from Les Tres Cales (II) archaeological site: 1–2. Sertorian glandes inscriptae; 3–4. D-shaped belt buckles; 5–6. La Tène III or late-type fibulae; 7–24. Clavi caligarii; 25–28. Buttons with triangular loop; 29. Glans inscripta from Santa María d'Escarp; 30. Massalia hemiobol (Mau.103); 31. Denarius from Bolskan (Villaronga and Benages 2011, 1417); 32. As (RRC 201/2); 33. Unit from Kese (Villaronga and Benages 2011, 1417); 34. Gens Cloulia quinarius (RRC 332/1); 35. P. Crepusius denarius (RRC 361-1C); 36. Q. Caecilius Metellus denarius (RRC 374/2). Coins on a scale of 1:1. (Photos and drawings by the authors.)

a precise dating of the phase to which it would have belonged (Fig. 8.4).⁵⁰ Three tanged bronze arrowheads include one of the C1 type and two of the C3 type.⁵¹ Finally, there is a possible catapult bolt or *pilum catapultarium* similar to those found at Emporion and Šmihel (Fig. 8.2).⁵²

We documented 26 fibula fragments (bows and pins), only 2 of which could belong to the Sertorian context: an Erice Nauheim type 7.1, very common during the Sertorian War, although unusually this one is made of iron; and a rare example that is difficult to classify (Fig. 7.5–6).⁵³ The latter has an unpierced foot and an appendix and can be compared to Erice type 13, although with a laminar bow decorated with linear molding that resembles the Alesia type.⁵⁴ It also has a spring with six coils and an unusual cord connecting system that is only documented in the unguiform fibulae of the 11.b variant.⁵⁵ All these characteristics make a 1st-c. BCE dating the most plausible.

Two D-shaped belt buckles (Fig. 7.3–4), three Type V button-and-loop fasteners, and a fragment of a triangular loop (Fig. 7.25–28) could be linked to a gladius suspension system.⁵⁶ While the Type V had a considerable longevity and was even manufactured into the Imperial period, it would fit into a Sertorian context, with parallels known from Cáceres el Viejo, Camp de les Lloses, and Sant Miquel de Sorba.⁵⁷ Sandal hobnails (clavi caligarii) included 17 of iron and one of bronze (Fig. 7.7–24), and were generally small (around 6–7 mm in diameter) with conical heads, making them similar to examples from the Julio-Claudian era.⁵⁸ Only two have somewhat larger-diameter heads (13 mm), which could correspond either to a different type or to an earlier chronology, linkable to a Sertorian War context. The flat circular heads of another 10 bronze hobnails suggest they were used not on shoes but on other leather items or furniture.

Finally, the study of the 463 coins found at Les Tres Cales has allowed us to define the three most important phases of occupation in terms of the number of coins: the Sertorian War, the Julio-Claudian era, and the Constantinian dynasty.⁵⁹ A total of 133 of the coins were minted between the Second Punic War and the first quarter of the 1st c. BCE. We do not doubt that the settlement was occupied during the war against the Carthaginians, but many of the coins from that period and also from the first half of the

⁵⁰ Quesada 1997, 369–77.

⁵¹ Ruiz Zapatero 1985, 930–37.

⁵² Emporion: Ble 2016, 226–27. Šmihel: Horvat 1997; Horvat 2002.

⁵³ Erice Lacabe 1995, 51–52. They appear at Cáceres el Viejo (Ulbert 1984, 58) and Camp de les Lloses (Ble 2016, 288).

⁵⁴ Erice Lacabe 1995, 68–70.

⁵⁵ Feugère 1985, 247–48; Erice Lacabe 1995, 63–64.

⁵⁶ Wild 1970, 137–44; Poux 2008.

⁵⁷ Ble 2016, 233–34.

⁵⁸ Such as those documented in the Augsburg-Oberhausen camp (Poux 2008, 376–81).

⁵⁹ Noguera et al. 2021. In any case, we have to be cautious in terms of the accuracy of the calculations, given that it is evident that many of the coins had a long period of use and were found at an archaeological site occupied over more than eight centuries that, moreover, had diverse functions, including as a *praesidium* and a *mansio*.




Fig. 8. Weaponry recovered at Les Tres Cales (I) archaeological site: 1. Pyramidal pilum head; 2. Fragments of a pyramidal head and haft socket belonging to a catapult bolt; 3. Pilum with haft socket and square-section shaft; 4. Spear head with a flat rhomboidal-section blade and shaft socket; 5. Javelin head with pointed shaft prolongation and shaft socket. (Photos and drawings by the authors.)

2nd c. BCE are very worn, suggesting that the majority were deposited many years later. Most Republican-period coins are Iberian bronzes from the 2nd or early 1st c. BCE, mainly from Kese (46) and Arse-Saguntum (9), although some were minted in the south of the Iberian Peninsula (4) or the Ebro valley (7) (Fig. 7.31 and 33). Early Roman bronze coins

included eight extremely worn asses from 211–206 BCE and five asses (Fig. 7.32), two quadrants, a triens, and four semis from the 2nd c. BCE, also very worn.⁶⁰ In contrast, most of the silver coins date to the late 2nd c. or the first years of the 1st c. BCE: a C. Renius denarius from 138 BCE (RRC 231/1), a Q. Minucius Rufus denarius from 122 BCE (RRC 277/1), a L. Appuleius Saturninus denarius from 104 BCE (RRC 317/3a), a T. Cloulius quinarius from 98 BCE (RRC 332/1c) (Fig. 7.34), a Q. Titius denarius from 90 BCE (RRC 341/2), three M. Porcius Cato quinarii from 89 BCE (343/2b), an anonymous denarius from 86 BCE (RRC 350 A/2), two denarii from 82 BCE, one a L. Manlius Torquatus (RRC 367/3) and the other a P. Crepusius (RRC 361/1c) (Fig. 7.35), and finally three denarii from 81 BCE, two Q. Caecilius Metellus (RRC 374/2) (Fig. 7.36) and one L. Cornelius Sulla (RRC 375/2). Finally, issues from southern Gaul date to the late 2nd c. and the first half of the 1st c. BCE, including eight small bronze coins from Massalia (Fig. 7.30), an imitation *DIKOI* drachma, and two Gallic potins.

Santa Maria d'Escarp (Massalcoreig, Lleida)

The archaeological site is located on river terraces that constitute a triangular-shaped spur of some 15 ha between the confluence of the Segre and Cinca rivers, 8 km to the north of where the Segre flows into the Ebro at Mequinensa (Fig. 9). To date we have only been able to carry out one survey campaign (in 2016), which yielded sherds of Iberian and Campanian A (Lamb. 7) and B (Lamb. 1) pottery. Coins included two semis from Castulo, two asses from Kelse, an as from Iltirta, and a semis from Ebusus. More significantly, two lead projectiles were found, one with the inscription *Q.SERTORI / PROCOS* on one side and *PIETAS* on the other (Fig. 7.29).

The site is clearly strategically placed to control communications, not only because it overlooks the confluence of the two rivers, but also because it is situated at an intersection of ancient and modern roads between the plain of Lleida, the gorge of the River Ebro, and the high plateau of Aragon. It is therefore no coincidence that two milestones from the second half of the 2nd c. BCE have been located in its vicinity, at Massalcoreig (Lleida) and Torrent de Cinca (Huesca).⁶¹ They were erected on the orders of Q. Fabius Labeo, proconsul between 118 and 114 BCE, and attest to the fact that this was the route of a road between the coast and the Ebro valley.

Analysis: archaeological indications of military activity during the Sertorian War

The documentation from the settlements described above allows us to integrate the northeast of the Iberian Peninsula into the general framework of the Sertorian War, and adds to recent research carried out in other territories, such as the coastal zones of Contestania, Carpetania, and the Vascon and Vaccaean territories.⁶² Taken together, this

⁶⁰ It is significant that an as (RRC 189/1) minted between 169 and 158 BCE was found next to another five asses minted between 211 and 206 BCE (mentioned above) in what would originally have been a cartridge-shaped purse, proof of the long life of these coins.

⁶¹ Járrega 2019, 146.

⁶² Beltrán Lloris 2002; Salinas 2014a. Contestania: Sala et al. 2014; Morillo and Sala 2019, 62–66, in which they describe Sertorius's guard posts on the Mediterranean coast. Carpetania: Bernárdez and Guisado 2019, with reference to other Sertorian conflict scenes in the center of the Iberian Peninsula. Vascon territory: Armendáriz 2008, with a summary of the possible indications of the



Fig. 9. *View from the north of the confluence of the Segre and Cinca rivers.* (*Photo: Google Earth, earth.google. com/web/.*)

new archaeological research paints a picture of a complex, large-scale conflict that affected the whole of the Iberian Peninsula.⁶³

The four archaeological sites discussed here share important characteristics. First, they are located in strategic places on important communications routes, as is shown by their proximity to Roman milestones and roads or fords across the River Ebro. Second, they occupy large areas of several dozen hectares, with low and widely dispersed finds densities. Likewise, despite geophysical surveys and archaeological sondages, in none of them have we been able to document built structures. All four sites were reoccupied in various periods for an identical military purpose (from the Second Punic War to the Battle of the Ebro in 1938), obviously because of their high strategic value. Finally, they all yielded relatively homogeneous assemblages of weapons, coins, and Roman Republican military equipment. Therefore, we believe that these were short-term military establishments: campaign camps or small garrisons stationed there for a specific purpose and time. The surface archaeological finds date these enclaves to the period of the Sertorian War.

The numismatic assemblages are defined by the majority presence of indigenous bronze coins from the 2nd and early 1st c. BCE, a lower number of 2nd-c. BCE Roman Republican bronze coins with a long period of use, and Roman denarii from immediately prior to the conflict. The presence of indigenous coins is directly related to their proximity to the

conflict in the eastern Pyrenees. Vaccaean territory: Sacristán 2011, 214, with a list of the settlements that were destroyed or abandoned as a consequence of the war.

⁶³ In any case, we have to proceed with caution, given the proliferation of settlements, Roman and indigenous, linked to the Sertorian War, sometimes based on just a few out-of-context finds (Morillo and Sala 2019, 67).

issuing mint. In other words, their distribution was mainly local or regional, and they cannot be attributed to one side of the conflict or another, even if some researchers propose that the optimate faction received more resources from the metropolis, while the populares used more indigenous coinage.⁶⁴ Recent studies link Iberian coin issues with the payment of indigenous auxiliary cavalry contingents who served in the Roman army in the late 2nd c. BCE.⁶⁵ In any case, their presence is constant in the military contexts of the time and they were without doubt used by both Roman and indigenous troops as fractional currency. Likewise, the prolonged use of Roman Republican bronze coins is a characteristic feature of the monetary circulation of the time and is widely attested at military camps such as Cáceres el Viejo, or in violently destroyed towns such as La Caridad.⁶⁶ Of particular note is the scarcity of Roman denarii minted after the year 80 BCE in hoards clearly linked to this conflict, such as that deposited in Valentia before its destruction, or in Emporion.⁶⁷ Two explanations can be put forward. First, these might be lost or misplaced coins and not hoards, meaning that both their loss and their subsequent find would have been fortuitous. Second, the denarii might have been mainly brought in by the armies sent from Rome, reaching northeastern Iberia with the troops of A. Luscus in 82 BCE and later with those of Perperna and Pompey in 77/76 BCE.

It is important to highlight the presence of coins from Gallia Transalpina, the majority of them small bronze examples from Massalia, but also coins from Longostaletes and the Volcae Arecomici, and Gallic potins.⁶⁸ These coins are rarely found on the Iberian Peninsula and are often linked to the presence of optimate troops, as in the case of the 56 small Massalia bronze coins found in Alcohuajate (Cuenca).⁶⁹ The presence of these coins in coastal settlements such as Les Tres Cales and La Palma could be interpreted simply as a consequence of maritime trade. However, following the historical account of the conflict and taking into consideration the military presence suggested by other archaeological indicators, we link them to the flow of supplies that arrived from north of the Pyrenees in a military context. The find of the two Massaliot hemioboloi among the coins belonging to the attackers of the Sertorian town of Azaila can be understood in the same context.⁷⁰

Metal tableware assemblages specific to the Sertorian context in a broad sense (125–75 BCE) often include Piatra Neamț- and Ornavasso-Ruvo-type jugs, Gallarate-type cups, the horizontal handles of Types 1A, 1B, and 1C *simpula*, and the vertical handles of Types 2, 3, and 4.⁷¹ Many of these pieces have been documented in key contexts, such as the Cáceres el

⁶⁴ Marcos 1999, 85–86.

⁶⁵ López Sánchez 2010; Ñaco 2017.

⁶⁶ Cáceres el Viejo: Ulbert 1984; Abásolo et al. 2008, 129–37. La Caridad: Ezquerra and Vicente 2015, 330–34.

⁶⁷ Valentia: Ripollès 2005. Emporion: Campo et al. 2016, 17.

⁶⁸ Py 2006, 480, considers that the minting of the coins with the legend *VOLCAE / AREC* could be a reflection of a Roman administrative initiative, perhaps a consequence of Pompey's actions between 76 and 73 BCE at the hands of the governor of Gallia Transalpina, M. Fonteius.

⁶⁹ Ibáñez and Blanco 1995.

⁷⁰ Romeo 2021.

⁷¹ Piatra Neamt- and Ornavasso-Ruvo-type jugs: Boube 1991; Mansel 2000. Gallarate-type cups: Feugère 1991. Horizontal *simpula* handles: Mansel 2004. Vertical *simpula* handles: Castoldi and Feugère 1991.

Viejo camp, the Spargi shipwreck dated to around 100 BCE, and the destruction levels of Delos from 69 BCE.⁷² In our study area, the most numerous ensemble was found at Camp de les Lloses.⁷³ However, the archaeological site that has yielded the largest number of wholly preserved examples is Libisosa.⁷⁴

The presence of La Tène III or late-type fibulae is of note, especially the simplest varieties of the Nauheim type (Erice 7.1.a and 7.1.b) that are frequently found in military contexts linked to the Sertorian conflict. Of particular note are the finds of the Cáceres el Viejo camp, the Camp de les Lloses vicus, and Libisosa itself.⁷⁵ Other documented forms include: Erice Type 6, also known as developed Nauheim with D section, at Camp de les Lloses and Sant Miquel de Sorba;⁷⁶ and Erice Type 13 with a raised foot, a rectangular transversal element, and a terminal adornment, found at Les Tres Cales and Cáceres el Viejo.

Other elements common in early 1st-c. BCE Roman Republican military contexts include caliga hobnails, fasteners, buckles, spurs, *tintinnabula*, rings, and surgical instruments, such as, for example, those documented in the small Sertorian forts on the Alicante coast, Cáceres el Viejo, and Camp de les Lloses.⁷⁷

The presence of weapons is another key element for identifying a Roman military occupation. However, if we exclude some pieces with a large typological variation, such as the *gladii hispanienses* that begin to appear in the 1st c. BCE, the shield umbos, or the helmets, other weapons are not chronologically diagnostic. For example, while the first examples of pila with pyramidal heads, narrower tangs, and longer shafts date to the 1st c. BCE, these were in use until the Julio-Claudian era and coexisted with socketed pila and simpler heads with a pointed shaft. Arrowheads were scarce, particularly compared with the preceding and subsequent conflict periods, and appear to have been a mixture of iron and bronze pieces of varying types. Thus, we find both local-tradition bronze heads with flat tang (Monteró, Camp de les Lloses) and Italic-tradition examples of iron with a simple elongated or trilobate head and a spiked tang (Numantia), or even pyramidal heads with sockets that can only be differentiated from the *pila catapultaria* by their size.

We have argued elsewhere that at least two metrological models for lead sling bullets would have coexisted in Hispania in the Republican period, one based on the Attic mina and the other on the Roman libra.⁷⁸ The first would have been the most widely used during the 3rd and 2nd c. BCE and had two calibers: the most common being 35 gm, equivalent to 8 drachmai, and another twice the weight, 70 gm or 16 drachmai. The second appeared during the Sertorian War and eventually completely replaced the previous model during the Second Roman Civil War, also with at least two different calibers: one of 55 gm, equivalent to 2 unciae or 1 sextans, and another of around 41 gm, equivalent to one-eighth

⁷² Cáceres el Viejo: Ulbert 1984. Spargi shipwreck: Pallarés 1987. Delos: Völling 1997.

⁷³ Duran et al. 2008; Duran et al. 2015.

⁷⁴ Uroz Rodríguez and Uroz Sáez 2014.

⁷⁵ Cáceres el Viejo: Ulbert 1984, 53–58, plates 7–8. Camp de les Lloses: Duran et al. 2008, 120; Ble 2016, 288–89.

⁷⁶ Erice Lacabe 1995, 44–45.

Alicante coast: Sala et al. 2014. Cáceres el Viejo: Ulbert 1984. Camp de les Lloses: Duran et al. 2008; Duran et al. 2015.

⁷⁸ Ble 2016, 169–84.

of a libra or 1 sescunx. Interestingly, the projectiles from Les Aixalelles and Les Tres Cales, regardless of whether or not they bear the Sertorius inscription, are based on the earlier Attic mina model. However, other projectiles from northeastern Iberia without inscriptions but dated to the time of this conflict follow the Roman model, as do projectiles attributed to the Sertorian War elsewhere. Those from the Ebro valley weigh around 40 gm (i.e., based on the sescunx) and those from Encinasola (Huelva) 55 gm, matching a sextans.⁷⁹ The same is true of the set of projectiles bearing the inscription *Q.MET* (Quintus Caecilius Metelus) from El Castillo de Miramontes (Azuaga).⁸⁰ Out of almost 2,000 projectiles, the three published examples weigh around 50 gm and are therefore close to the sextans.

Without a doubt, what best characterizes the historical context of the settlements along the lower reaches of the River Ebro are sling bullets with the inscriptions Q.SERTO or Q. SERTORI / PROCOS (Fig. 10). In total we have found seven projectiles of this type, with the formulations VERITAS, FIDES, and PIETAS and the fasces and gubernacula symbols on the opposite side. The finding of these projectiles fits perfectly with the distribution of the rest of the Sertorian glandes inscriptae documented along the length of the Ebro axis.⁸¹ Most of these were isolated finds, although sometimes they were discovered along with militaria, Roman Republican coins, or the remains of weapons. This is the case, for example, for the finds from the possible Sertorian camp of Cintruénigo-Fitero in Navarra, which include coins, stone ballista balls, a pilum catapultarium head, and dozens of lead slingshot projectiles, among which were four with the inscription Q.SERT, one with PIETAS on the other side.⁸² Another two projectiles with the inscription PIETAS were found at Irulegui Castle in Aranguren (Navarra); a projectile from Gabarda in Usón (Huesca) bears the gubernaculum symbol; a projectile with the ancora symbol was found in an unspecified place in the province of Zaragoza; and another four projectiles from Navarra include two with the inscriptions PIETAS and FIDES and two more with the gubernaculum symbol.⁸³

However, the finds of this type of projectile also describe a second distribution pattern, following an axis perpendicular to the Ebro valley between Soria and Guadalajara (Fig. 10). A projectile with the inscription *PIETAS* comes from the Roman camp of Renieblas.⁸⁴ More than half of the Sertorian projectiles on the Iberian Peninsula have been documented in the province of Guadalajara: a total of 32 examples from the localities of La Muela de Alarilla (Alarilla), La Muela de Taracena (Taracena), Dehesa de la Algarga (Illana), and La Muela de Alcocer (Alcocer), along the courses of the rivers Tajo and Henares and relatively close to each other.⁸⁵ Six of the examples have the inscription *VERITAS*, one *FIDES*, and two

⁸⁰ Stylow 2005, 251; Díaz Ariño 2005, 233.

- ⁸³ Aranguren: Armendáriz 2008, 48–50. Gabarda: Stylow 2005, 251–252. Navarra: García Garrido and Lalana 1991–93, 103.
- ⁸⁴ Gómez-Pantoja and Morales 2002, who defend the Sertorian chronology of Camps IV and V of La Gran Atalaya.
- ⁸⁵ In the case of the projectiles from private collections or isolated finds, the publications tend to be repetitive and confusing and therefore we avoid systematically citing their appearances in the diverse existing publications. Three of these projectiles are mentioned in Bernárdez and Guisado 2019, 105–13, and the rest of them together in Gamo 2012. Translator's note: in

⁷⁹ Díaz Ariño 2005, 233–234.

⁸¹ Díaz Ariño 2005.

⁸² Medrano and Remírez 2009, 380. It appears there may be more projectiles with inscriptions in the hands of private individuals.

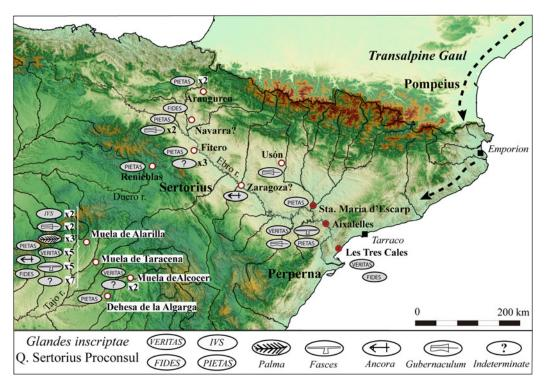


Fig. 10. Map of the northeast of the Iberian Peninsula showing the distribution of the projectiles with inscriptions referring to *Q*. Sertorius. (Map by the authors.)

PIETAS. The *ancora* symbol is documented once, the fasces symbol five times, and the *gubernaculum* symbol twice. There were also two projectiles with the legend *IVS* and three with the *palma* symbol, motifs that have not been found anywhere else on the Iberian Peninsula. In the case of Dehesa de la Algarga, the projectiles have been linked to the ancient Carpetanian town of Caraca (probably Virgen de la Muela, Driebes), whereas for La Muela de Alcocer a link with a Roman camp has been proposed.⁸⁶

There is a noteworthy absence of projectiles of this type on the eastern coast of the Iberian Peninsula, despite the intensive military activity in that area, above all during the campaign of 75 BCE, when Valentia was destroyed and Pompey and Sertorius clashed in Sucro, an area that also had several Sertorian garrisons.⁸⁷

It is difficult to determine the precise chronology of the 57 projectiles with the inscription *Q.SERTO*, given that none has a stratigraphic context. Nor does there appear to be a clear pattern in the distribution of the inscriptions or symbols. Dates have been proposed that coincide with conflict activity in the area of the finds. For example, Miguel Beltrán proposes that they should be dated between 77 and 74 BCE, as they are found in areas of Sertorian activity at a time when that faction enjoyed a more consolidated position.⁸⁸

Spanish, the word *muela* refers to a steep hill with a flat, plateau-like peak, a characteristic morphology of the river terraces of the zone.

⁸⁶ Bernárdez and Guisado 2019, 110–12.

⁸⁷ Espinosa et al. 2014; Sala et al. 2014.

⁸⁸ Beltrán Lloris 1990, 224–25.

Armin Stylow dates the projectiles between the beginning of the conflict and approximately 76 BCE, as does Borja Díaz Ariño.⁸⁹ In the case of the projectiles found in Navarra, Javier Armendáriz considers they are from between 76 and 74 BCE.⁹⁰ The presence of these *glandes inscriptae* in the present-day province of Guadalajara has been interpreted as a consequence of Hirtuleius's or Sertorius's campaigns in 77 BCE, as they advanced toward the Ebro valley, or at a later date during the optimates' offensive in the final years of the conflict. Emilio Gamo proposes an earlier chronology of 78–77 BCE, whereas María José Bernárdez and Juan Carlos Guisado link the projectiles to the optimates' campaigns of 75 and 74 BCE.⁹¹

Discussion: reconstructing the Sertorian War

Sertorius reached the height of his military power during the autumn and winter of 77–76 BCE, when he enjoyed his greatest control over Hispanic territory and had just received 20,000 legionaries from Italy under the command of Perperna. He clearly expounded the strategic proposals of the following campaign as reported by Livy.⁹² The main objective was to prevent Pompey, who was situated in the Pyrenees, from joining up with Q. Caecilius Metellus. Thus, while Hirtuleius was charged with slowing down Metellus in the south of Hispania, Perperna was doing the same with Pompey in the northeast, stationing his troops in the lower reaches of the River Ebro while continuing to avoid open field combat (Fig. 11). Sertorius's own troops occupied the middle and upper course of the Ebro to prevent a possible Pompeian incursion.

Control of the center of the Iberian Peninsula was fundamental to this strategy, allowing Sertorius to quickly relocate his armies, precisely to the area in which the largest number of inscribed projectiles has been found. Moreover, the movement of the armies and of their supplies during the conflict is testimony to the multiple connections that existed between them. In this sense, military activity on one site could have results in other theaters of the conflict, as demonstrated by the numerous signs of destruction, abandonment, or major transformation in northeastern Hispania. The military sites and roads, the majority of which predate the Sertorian War, facilitated this connectivity, reinforced by new strategic installations.⁹³ Without offering an exhaustive list, following the southern slopes of the Pre-Pyrenees, we can mention the castella of La Vispesa (Tamarite de Litera, Huesca), Monteró (Camarasa, Lleida), and Sant Miquel (Sorba, Barcelona), and the logistics cantonment of Camp de les Lloses (Tona, Barcelona).⁹⁴

The sites presented in this article correspond to the specific needs of the Sertorian strategy. Les Aixalelles and Santa Maria d'Escarp can be understood as related to the defense of the access to the Ebro valley and Iltirta/Ilerda. It seems reasonable to assume that the town, which was where Manlius concentrated his troops in 79 BCE, was by that time under Sertorian control. Furthermore, Ilerda was one of the last towns to surrender to the

⁸⁹ Díaz Ariño 2005; Stylow 2005, 251–52.

⁹⁰ Armendáriz 2008, 284 n.61.

⁹¹ Gamo 2012, 66; Bernárdez and Guisado 2019, 114.

⁹² Livy, Per. 91.22.7–11.

⁹³ Ñaco and Principal 2012, 177.

⁹⁴ La Vispesa: Maestro et al. 2007–8. Monteró: Principal et al. 2015. Sant Miquel: Asensio et al. forthcoming. Camp de les Lloses: Duran et al. 2008; Duran et al. 2015.

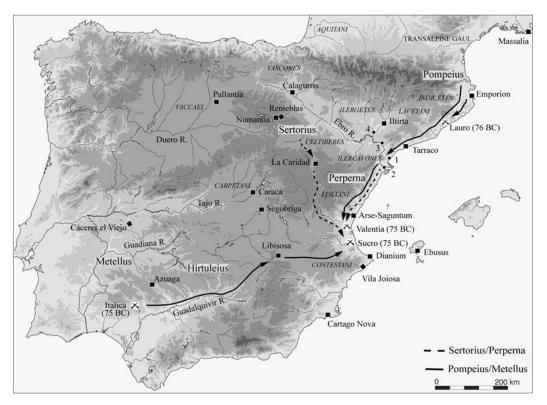


Fig. 11. Map of the Iberian Peninsula, showing the locations of the main actions in the conflict between 76 and 75 BCE. (Map by the authors.)

optimates. It is significant that both sites, Les Aixalelles and Santa Maria d'Escarp, control the access to Ilerda from the south and also the crossing of the River Ebro. La Palma and Les Tres Cales had a similar role: they controlled the Via Heraklea, the most important road along the coast between Gallia and the Levante region. Several fortifications in use during the conflict are spread along the Via Heraklea, including the oppida of Kerunta (Sant Julià de Ramis, Girona) and Olérdola (Tarragona), and the castella of Puigpelat (Tarragona) and Costa de la Serra (La Secuita, Tarragona).⁹⁵ The last three sites surround Tarraco, highlighting its importance as a communications hub, both for the Sertorians and for the optimates, that offered an easy connection to Ilerda and the Ebro valley.

In the spring of 76 BCE,⁹⁶ Pompey began to march southward following the Mediterranean coast, where the Indiketes and Lacetani were his allies,⁹⁷ while Sertorius was able to count on the Ilergetes, Ilercavones, and Contestani, among other peoples (see Fig. 11). In this context, Pompey came to the assistance of the town of Lauro, which

⁹⁵ Kerunta: Burch et al. 2011. Olérdola: Molist 2014. Puigpelat: Díaz and Ramírez 2015.

⁹⁶ One year earlier, if we follow Konrad's 1995 hypothesis.

⁹⁷ Sall. *Hist.* 2.98.5. In this context, we have to assume that Pompey controlled the town of Emporion, a naval base where he received supplies and set up a camp. In fact, a hoard of 200 Roman denarii was recently discovered there. It had been concealed in a storage space in 74–73 BCE and may have been amassed in Italy or Transalpine Gaul (Campo et al. 2016, 22–23).

was under siege by Sertorius.⁹⁸ Contrary to general opinion, we propose a new location for this town north of the Ebro and not to the south.⁹⁹ If we follow the traditional opinion, it would imply a very large retreat for Pompey and his army. In fact, after the defeat at Lauro, Pompey once again took refuge in the Pyrenees, rather than to the north of the River Ebro, which would have been the logical option had he been in control of that area.¹⁰⁰

During the following campaign in 75 BCE, Pompey was able to cross the River Ebro, defeat Perperna's and Herennius's troops and conquer Valentia, but he was brought to a halt by Sertorius a little further to the south, at Sucro. Nevertheless, the real turning point in the conflict was Metellus's victory over Hirtuleius, as it allowed the optimate armies to unite. That signaled the beginning of the slow decline of the Sertorian armies. In 74 BCE, Sertorius retreated toward Celtiberia and continually had to assist towns that were being besieged by Pompey and Metellus in the north and in the Ebro valley. In 73 BCE, Pompey took possession of a large part of the Mediterranean coast and Celtiberia. Amid defeats of the populares faction, Sertorius was betrayed and assassinated in 72 BCE and shortly afterward Perperna was defeated and killed. In this historical context it seems obvious that the archaeological footprint of the conflict in the far northeast of the Iberian Peninsula would have to be dated to between 77 and 74 BCE, during which time there were multiple confrontations in the area.

As highlighted previously, the connections between Hispania and Transalpine Gaul were developed during the 2nd c. BCE, as underscored by Manlius's expedition.¹⁰¹ Control of the northeast was paramount to the optimate strategy, as it connected its rearguard, Gaul, with the main theaters of conflict, the Ebro valley and the Mediterranean coast.¹⁰² Not only was Transalpine Gaul a passage through which to move troops and resources but, after Pompey's campaigns and reorganization in 77 BCE, it provided the logistic support required by the armies operating in Hispania.¹⁰³ However, two years after crossing the Pyrenees Pompey had already exhausted his resources. The letter he wrote to the Senate in the winter of 75 BCE appealing for more financial resources reveals the logistical difficulties the optimates were experiencing.¹⁰⁴ In response to his request, Pompey received two new legions, and a new governor, M. Fonteius, was appointed for Gallia Transalpina for the period 74–72 BCE.¹⁰⁵ He provided the supplies needed, recruited cavalry units, reconditioned the Via Domitia, and provided shelter for part of the army during the winter.¹⁰⁶ The accusations of corruption faced by Fonteius at the end of his governorship, probably the product of ad hoc requisitions, point to the massive pressure placed on the province to sustain the armies. The presence of auxiliary troops and supplies

- ¹⁰³ Konrad 1995, 184–87.
- ¹⁰⁴ Sall. *Hist*. 2.98; Plut. *Pomp*. 20.1–2.

⁹⁸ Plut. Sert. 18.5–11.

⁹⁹ Noguera forthcoming.

¹⁰⁰ Guàrdia 2016 places the mint that issued the Iberian coins from Lauro in the Iberian settlement of Puig del Castell (Cànoves i Samalús, Barcelona).

¹⁰¹ Ñaco and Principal 2012, 177.

¹⁰² Amela 2019.

¹⁰⁵ Ebel 1979, 97–98.

¹⁰⁶ In fact, he was accused of extortion and poor governance, perhaps in relation to the high exactions he imposed on the territory to defray the cost of aiding the campaign in Hispania (Cic. *Font.* 6.13).

from Gaul appears to be reflected in the finds on the Iberian Peninsula of coins from Massalia and issues from different towns in southern Gaul.

The distribution of sling projectiles with inscriptions alluding to the virtues and attributes of Q. Sertorius along more than 300 km of the Ebro valley, from the Pyrenees in Navarra to the river mouth on the Mediterranean, corresponds to the strategy proposed by Sertorius in the winter of 77–76 BCE, when he was readying troops, distributing provisions, and organizing the manufacture of weapons.¹⁰⁷ This logistical effort, with its complex and structured deployment over a considerable distance, could only be maintained during 76 and 75 BCE, precisely the years in which Sertorius controlled a large part of Hispania Citerior and was at the peak of his prestige and support among the indigenous peoples. Therefore, we believe that the archaeological sites of Santa Maria d'Escarp, Les Aixalelles, Les Tres Cales, La Palma, and many others along this axis were occupied by detachments of Sertorian troops during that period. When Perperna found himself outflanked on the River Ebro during the campaign of 75 BCE, the deployment lost its raison d'être.

Conclusions

The research presented in this article shows the possibilities of a detailed analysis of sites such as Roman marching camps that were not only temporary but have also been extensively altered by postdepositional processes. In these extreme cases, the absence of structural remains and the lack of archaeological context for the artifactual evidence is somewhat compensated for by the absolute dating deduced from some of the finds, in particular coins and inscribed slingshot bullets. This study has proposed that particular artifact types are indicative of military occupation during the Sertorian War: Iberian coins, Nauheim fibulae, Piatra Neamț jars, and *glandes inscriptae*. All the sites mentioned share various concentrations of these artifacts and a privileged geographical location on the banks of the River Ebro or the Mediterranean coast. Further comparison of the similarities and differences in the record between these and other known archaeological sites allows us to understand a historical conflict such as the Sertorian War on a regional scale. The combination of the chronological information from the artifacts and the historical account from written sources allows attribution of the whole military deployment to a particular campaign between 76 and 75 BCE.

Acknowledgments: We would like to thank the reviewers for their thoughtful comments, which have contributed greatly to improving this article. Research for this article was funded by the quadrennial projects of the Catalan Regional Government Department of Culture 2014–17 (2014/100775) and 2018–21 (CLT009-18-00031), War and conflict in the northeast of the Iberian Peninsula in the Roman Republican period (3rd–1st c. BCE). Support was received from the University of Barcelona Faculty of Geography and History Research Committee.

Supplementary Materials: The Supplementary Materials contain tables documenting the Roman, Iberian, and other coinage found at La Palma, Les Aixalellas, and Les Tres Cales. To view the Supplementary Materials for this article, please visit https://doi.org/10.1017/S1047759422000010.

¹⁰⁷ Livy, Per. 91.22.4–5.

References

- Abásolo, J. A., M. L. González, and B. Mora. 2008. "Recientes investigaciones en el Campamento de Cáceres el Viejo." In Arqueología urbana en Cáceres. Investigaciones e intervenciones recientes en la ciudad de Cáceres y su entorno, ed. P. J. Sanabria, 115–43, Cáceres: Junta de Extremadura.
- Amela, L. 2016. "Un pasaje del De Bello Gallico (3, 20, 1): La participación de L. Manlio en el conflicto sertoriano." Anuari de Filologia. Antiqua et Mediaevalia 6: 23–40.
- Amela, L. 2019. "Pompeyo Magno y la Galia Transalpina: La guerra sertoriana." *Helmantica* 70, no. 204: 9–52.
- Armendáriz, J. 2008. *De aldeas a ciudades. El poblamiento durante el primer milenio a.C. en Navarra.* Trabajos de Arqueología Navarra, Monografías Arqueológicas 2. Alicante: Biblioteca Virtual Miguel de Cervantes.
- Asensio, D., F. Cantero, R. Cardona, B. Gil, J. Morer, J. Pou, and L. Sánchez. Forthcoming. "Los conjuntos cerámicos del núcleo fortificado de época republicana de Sant Miquel de Sorba (Berguedà, Barcelona)." In Cultura material romana en la Hispania republicana. Contextos privilegiados y estado de la cuestión, ed. H. Uroz and A. Ribera. Lezuza: Alicante.
- Bellón, J. P., C. Rueda., M. A. Lechuga, and M. I. Moreno. 2016. "An archaeological analysis of a battlefield of the Second Punic War: The camps of the battle of Baecula." *JRA* 29: 73–104.
- Beltrán Lloris, F. 1990. "La 'pietas' de Sertorio." Gerión 8: 211-26.
- Beltrán Lloris, F. 2002. "La etapa de Sertorio en el Valle del Ebro." Pallas 60: 45-92.
- Berger, F., F. Bittman, M. Geschwinde, P. Lönne, M. Meyer, and G. Moosbauer. 2010. "Die römischgermanische Auseinandersetzung am Harzhorn (Ldkr. Northeim, Niedersachsen)." *Germania* 88: 313–402.
- Bernárdez, M. J., and J. C. Guisado 2019. "Sertorio en Guerra: Nuevos datos sobre las guerras civiles romanas en el entorno de Caraca." In *En ningún lugar... Caraca y la romanización de la Hispania interior*, ed. E. Gamo, J. Fernández, and D. Álvarez, 103–19. Guadalajara: Diputación de Guadalajara.
- Ble, E. 2016. "Guerra y conflicto en el nordeste de Hispania durante el período romano republicano (218–45 a.C.): La presencia del ejército romano a partir de sus evidencias arqueológicas metálicas." PhD diss., Univ. de Barcelona.
- Boube, C. 1991. "3. Les cruches." In *La vaisselle tardo républicaine en bronze. Actes de la table-ronde CNRS organisée à Lattes du 26 au 28 avril 1990,* ed. M. Feugère and C. Rolley, 23–45. Dijon: Université de Bourgogne, Centre de recherches sur les techniques gréco-romaines.
- Burch, J., J. Nolla, and J. Sagrera. 2011. Excavacions arqueològiques a la muntanya de Sant Julià de Ramis
 4. Les defenses de l'oppidum de Kerunta. Girona: Ajuntament de Sant Julià de Ramis; Universitat de Girona.
- Campo, M., P. Castanyer, M. Santos, and J. Tremoleda. 2016. "Tesoro de denarios romanos hallado en la Ínsula 30 de Empúries (74–73 a.C.)." *Numisma* 260: 7–37.
- Castoldi, M., and M. Feugère. 1991. "6. Les simpulums." In *La vaisselle tardo républicaine en bronze. Actes de la table-ronde CNRS organisée à Lattes du 26 au 28 avril 1990,* ed. M. Feugère and C. Rolley, 60–88. Dijon: Université de Bourgogne, Centre de recherches sur les techniques gréco-romaines.
- Cerdeño, M. L., and E. Gamo 2016. "Estudio preliminar del campamento romano de La Cabeza del Cid (Hinojosa, Guadalajara, España)." *Complutum* 27, no. 1: 169–84.
- Cinca, J. L., J. L. Ramírez, and J. Velaza. 2003. "Un depósito de proyectiles de catapulta hallado en Calahorra (La Rioja)." *ArchEsp* 76: 263–71.
- Crawford, M. H. 1974. Roman Republican Coinage. Cambridge: Cambridge University Press.
- Crusafont, M., J. Benages, and J. Noguera. 2016. "Silver Visigothic coinage." NC 176: 241-63.
- Díaz, M., and R. Ramírez. 2015. "El asentamiento militar de Puigpelat (Alt Camp, ager tarraconensis), un castellum tardorrepublicano en tierras tarraconenses." RArqPonent 25: 263–78.
- Díaz Ariño, B. 2005. "Glandes inscriptae de la Península Ibérica." ZPE 153: 219-36.
- Depeyrot, G. 1999. Les monnaies hellénistiques de Marseille. Collection Moneta 16. Wetteren: Moneta.
- Duran, M., I. Mestres, and J. Principal. 2008. *Les col·leccions de l'exposició permanent del Camp de les Lloses*. Tona: Ajuntament de Tona; Generalitat de Catalunya, Direcció General del Patrimoni Cultural; Fundació Caixa Catalunya.
- Duran, M., I. Mestres, J. Principal, and C. Padrós. 2015. "El Camp de les Lloses (Tona, Osona): Un post avançat amb tallers metal·lúrgics al servei de la logística de l'exèrcit romanorepublicà (125–75 ane)." *RArqPonent* 25: 293–307.

- Ebel, C. 1979. *Transalpine Gaul: The Emergence of a Roman Province*. Studies of the Dutch Archaeological and Historical Society 4. Leiden: Brill.
- Erice Lacabe, R. 1997. Las fíbulas del nordeste de la Península Ibérica. Siglos I a.e. al IV d.e. Zaragoza: Institución Fernando el Católico.
- Espinosa, A., D. Ruiz, A. Marcos, P. Peña, and A. Martínez. 2014. "El campamento militar de las guerras sertorianas de Villajoyosa." In Las guerras civiles romanas en Hispania. Una revisión histórica desde la Contestania, ed. F. Sala and J. Moratalla, 115–25. Alicante: Universidad de Alicante.
- Ezquerra, B., and J. D. Vicente. 2015. "Las monedas de la ciudad tardo-republicana de la Caridad (Caminreal, Teruel)." In *De las ánforas al museo. Estudios dedicados a Miguel Beltrán Lloris*, ed. I. Aguilera, F. Beltrán Lloris, M. J. Dueñas, C. Lomba, and J. A. Paz, 327–43. Zaragoza: Institución Fernando el Católico.
- Fernández-Götz, M., and M. Roymans, eds. 2018. *Conflict Archaeology: Materialities of Collective Violence from Prehistory to Late Antiquity.* EAA Monograph Series "Themes in Contemporary Archaeology" 5. New York: Routledge.
- Ferreruela, A., and J. A. Mínguez. 2006. "Excavaciones arqueológicas en la ciudad romanorrepublicana de 'La Cabañeta' (El Burgo de Ebro, Zaragoza): Campañas de 2004 y 2005." *Salduie* 6: 331–39.
- Feugère, M. 1985. Les fibules en Gaule méridionale. De la conquête à la fin du Ve s. ap. J.-C. Revue archéologique de Narbonnaise Suppl. 12. Paris: Éditions du CNRS.
- Feugère, M. 1991. "5. Les gobelets." In La vaisselle tardo républicaine en bronze. Actes de la table-ronde CNRS organisée à Lattes du 26 au 28 avril 1990, ed. M. Feugère and C. Rolley, 53–59. Dijon: Université de Bourgogne, Centre de recherches sur les techniques gréco-romaines.
- Feugère, M., M. Gagnol, and L. Buffat. 2020. "The nature and dating of Republican camps at Lautagne (Valence) through the small finds." *JRA* 33: 331–40.
- Gamo, E. 2012. *Corpus de inscripciones latinas de la provincia de Guadalajara*. Guadalajara: Diputación de Guadalajara.
- García Garrido, M., and L. Lalana. 1991–93. "Algunos glandes de plomo con inscripciones latinas y púnicas hallados en Hispania." ActaNum 21–23: 101–7.
- García Morá, F. 1991. Un episodio de la Hispania republicana. La guerra de Sertorio. Planteamientos iniciales. Granada: Universidad de Granada.
- Garcia Rubert, D., and M. Villalbí. 2002. "Un probable context funerari d'època iberoromana a la partida de la Carrova (Amposta, Montsià)." In I Jornades d'Arqueologia Ibers a l'Ebre. Recerca i interpretació, ed. J. Noguera, 229–50. Ilercavònia 2. Tivissa: Centre d'Estudis de la Ribera d'Ebre.
- Gómez-Pantoja, J., and F. Morales. 2002. "Sertorio en Numancia: Una nota sobre los campamentos de La Gran Atalaya." In *Arqueología militar romana en Hispania*, ed. A. Morillo, 303–10. Anejos de Gladius 5. Madrid: CSIC, Instituto Histórico Hoffmeyer.
- Guàrdia, M. 2016. "Lauro y el poblado ibérico del Puig del Castell de Samalús (Cànoves i Samalús, Barcelona): Hacia una nueva propuesta de la localización de la ceca." In *Actas XV Congreso Nacional de Numismática*, ed. P. Grañeda, 863–86. Madrid: Museo Casa de la Moneda.
- Horvat, J. 1997. "Roman Republican weapons from Šmihel in Slovenia." Journal of Roman Military Equipment Studies 8: 105–20.
- Horvat, J. 2002. "The hoard of Roman Republican weapons from Grad near Šmihel." ArhVest 53: 117–92.
- Ibáñez, M., and J. Blanco 1995. "Un ensemble de petits bronzes massaliotes en Celtibérie," *Bulletin de la Société française de numismatique* 50: 979–84.
- Járrega, R. 2019. "La Vía Augusta no es un topónimo: Aproximación a la organización territorial del Este de Hispania en época de Augusto." *Quaderns de Prehistoria i Arqueología de Castelló* 37: 143–67.
- Jones, R. 2009. "Troop movements in Scotland: The evidence from marching camps." In *Limes XX. Estudios sobre la frontera romana. Roman Frontier Studies*, ed. A. Morillo, N. Hanel, and E. Martín, 865–77. Anejos de Gladius 13. Madrid: Consejo Superior de Investigaciones Científicas.
- Konrad, C. F. 1995. "A new chronology of the Sertorian War." Athenaeum 83, no. 1: 157-87.
- López Sánchez, F. 2010. "Moneda ibérica y gens Mariana (107-90 a.C.)." Gladius 30: 171-90.
- Luik, M. 2010. "Los hallazgos de armas en los campamentos romanos alrededor de Numancia." *Gladius* 30: 61–78.

- Maestro, E., A. Domínguez, and A. Magallón. 2007–8. "El proceso de romanización en la provincia de Huesca: La Vispesa (Tamarite de Litera) y Labitolosa (La Puebla de Castro)." *Veleia* 24–25: 989–1016.
- Marcos, C. 1999. "La moneda en tiempos de guerra: El conflicto de Sertorio." In *III Curs d'història monetària d'Hispania. Moneda i exèrcits,* 83–106. Barcelona: Gabinet Numismàtic de Catalunya.
- Mansel, K. 2000. "Spätrepublikanisches Bronzegeschirr aus der Siedlung vom Morro de Mezquitilla (Algarrobo, Málaga)." *MM* 41: 197–225.
- Mansel, K. 2004. "Vajilla de bronce en la Hispania republicana." In *La vajilla ibérica en época helenística. Siglos IV–III al cambio de era*, ed. R. Olmos and P. Rouillard, 19–30. Collection de la Casa de Velázquez 89. Madrid: Casa de Velázquez.
- Martín, A., A. Rigo, and E. Sintas. 1993. "Les Tres Cales, l'Ametlla de Mar." In *Anuari d'Intervencions Arqueològiques a Catalunya 1: Época Romana i Antiguitat Tardana (Campanyes 1982–1989)*. Barcelona: Generalitat de Catalunya.
- Maurel, G. 2016. Corpus des monnaies de Marseille. Provence, Languedoc oriental, vallée du Rhône. Poses: Éditions Monnaies d'Antant.
- Medrano, M., and S. Remirez. 2009. "Nuevos testimonios arqueológicos romano-republicanos procedentes del campamento de Sertorio en el curso bajo del río Alhama (Cintruénigo-Fitero, Navarra)." In Los vascones de las fuentes antiguas. En torno a una etnia de la antigüedad peninsular, ed. J. Andreu Pintado, 371–401. Col·lecció Instrumenta 32. Barcelona: Universitat de Barcelona.
- Molist, N. 2014. "La fortificación tardorrepublicana de Olérdola y el control del acceso norte a Tarraco." In *Las guerras civiles romanas en Hispania. Una revisión histórica desde la Contestania,* ed. F. Sala and J. Moratalla, 229–47. Alicante: Universidad de Alicante.
- Morillo, A., and F. Sala 2019. "The Sertorian Wars in the conquest of Hispania: From data to archaeological assessment." In *Julius Caesar's Battle for Gaul: New Archaeological Perspectives*, ed. A. P. Fitzpatrick and C. Haselgrove, 49–72. Oxford: Oxbow Books.
- Neira, M. L. 1986. "Aportaciones al estudio de las fuentes literarias antiguas de Sertorio." *Gerión* 4: 189–212.
- Noguera, J. 2012. "La Palma-Nova Classis: A Publius Cornelius Scipio Africanus encampment during the Second Punic War in Iberia." MM 53: 262–88.
- Noguera, J. 2014. "El jaciment de Tres Cales (l'Ametlla de Mar, Tarragona): De *praesidium* a *mutatio*?" In *Entre Tarraco i l'Ebre. L'Ametlla de Mar a l'antiguitat*, ed. T. Cartes and A. Farnós, 40–48. Ametlla de Mar and Amposta: Ajuntament de l'Ametlla de Mar and Museu de les Terres de l'Ebre.
- Noguera, J. Forthcoming. "¿Dónde está la ciudad de *Lauro*, destruida durante las guerras sertorianas?" *Athenaeum*.
- Noguera, J., D. Asensio, E. Ble, and R. Jornet. 2014. "The beginnings of the Roman conquest of Hispania: Archaeological evidence of the assault and destruction of the Iberian city of Castellet de Banyoles (Tivissa, Tarragona)." JRA 27, no. 1: 60–81.
- Noguera, J., E. Ble, J. López Vilar, and P. Valdés. 2018. "El proyecto Guerra y conflicto en el nordeste de la Península Ibérica en época romano-republicana (siglos III–I a.C.): Metodología y novedades." In Accampamenti, guarnigioni e assedi durante la Seconda Guerra Punica e la conquista romana (secoli III–I a.C.) prospettive archeologiche, ed. B. Vallori, J. P. Bellón, and C. Rueda, 57– 70. Rome: Edizioni Quasar.
- Noguera, J., E. Ble, and P. Valdés. 2013. La Segona Guerra Púnica en el nord-est d'Ibèria. Una revisió necessària. Premi d'Arqueologia Memorial Josep Barberà i Farràs 10. Barcelona: Societat Catalana d'Arqueologia.
- Noguera, J., E. Ble, and P. Valdés. 2015. "Metal detecting for surveying marching camps? Some thoughts regarding methodology in light of the lower Ebro Roman camps project's results." In *Limes XXII: Proceedings of the 22nd International Congress of Roman Frontier Studies*, ed. L. F. Vagalinski and N. Sharankov, 853–60. Bulletin of the National Archaeological Institute 52. Sofia: National Archaeological Institute.
- Noguera, J., E. Ble, and P. Valdés. 2020. "Hannonis cis Hiberum prouincia erat: La presència de l'exèrcit cartaginès entre l'Ebre i els Pirineus durant la Segona Guerra Púnica." In *Col·loqui Arqueopyrenae 2. Els Pirineus en el marc de la Segona Guerra Púnica (218–202 ane). Territori de pas i de contacte*, 41–62. Treballs d'Arqueologia 24. Barcelona: Universitat Autònoma de Barcelona, Servei de Publicacions.

- Noguera, J., J. Principal, and T. Naco. 2013. "La actividad militar y la problemática de su reflejo arqueológico: El caso del NE de la Citerior (218–45 a.C.)." In *La guerre et ses traces. Conflits et sociétés en Hispanie à l'époque de la conquête romaine (IIIe–Ier s. av. J.-C.),* ed. M. Navarro and F. Cadiou, 19–44. Mémoires 37. Bordeaux: Ausonius.
- Noguera, J., E. Ble, P. Valdés, X. Sicart, J. E. Vila, and J. Ralda. 2021. "Prospección electromagnética, posicionamiento GPS y SIG: Análisis numismático del asentamiento de Les Tres Cales (l'Ametlla de Mar, Tarragona)." In XVI Congreso Nacional de Numismática. Tesoros y hallazgos monetarios. Protección, estudio y musealización, ed. A Estrada-Rius and M. Clua Mercadal, 229– 245. Barcelona: Museo Nacional d'Art de Catalunya.
- Noguera, J., and N. Tarradell 2009. "Noticia sobre las monedas del campamento romano de la Segunda Guerra Púnica de la Palma (l'Aldea, Tarragona)." In XIII Congreso Nacional de Numismática "Moneda y Arqueología," ed. A. Arévalo González, 119–42. Madrid: Museo Casa de la Moneda; Cadiz: Universidad de Cádiz.
- Ñaco, T. 2017. "'Conectividad,' integración militar y 'estrés bélico' en el N.E. de Hispania Citerior." In Roma en la Península Ibérica presertoriana. Escenarios de implantación militar provincial, ed. J. Principal, T. Ñaco, M. Duran, and I. Mestres, 17–38. Col·lecció Instrumenta 56. Barcelona: Universitat de Barcelona.
- Ñaco, T., and J. Principal 2012. "Outposts of integration? Garrisoning, logistics and archaeology in north-eastern Hispania, 133–82 BCE." In *Processes of Integration and Identity Formation in the Roman Republic* S. Roselaar, 159–77. Leiden: Brill.
- Ñaco, T., and J. Principal 2018. "Sertorius, a warlord in Hispania?' In War, Warlords and Interstate Relations in the Ancient Mediterranean, ed. T. Naco del Hoyo and F. López Sánchez, 380–414. Leiden: Brill.
- Padrós, C. 2016. "La implantació militar romana a Catalunya: Caracterització d'espais militars al NE de la Citerior en època tardorepublicana (ss. II–I ane)." PhD diss., Univ. Rovira i Virgili.
- Pallarés, F. 1987. "Il relitto della nave romana di Spargi: Campagne di scavo 1958–1980." Archeologia Subacquea 3: 89–102.
- Peralta Labrador, E., J. Camino Mayor, and J. F. Torres-Martínez. 2019. "Recent research on the Cantabrian Wars: The archaeological reconstruction of a mountain war." JRA 32: 421–38.
- Pollard, T., and I. Banks 2005. "Why a journal of conflict archaeology and why now?" Journal of Conflict Archaeology 1: iii-vii.
- Poux, M. 2008. "L'empreinte du militaire tardo-républicain dans les faciès mobiliers de La Tène finale: Caractérisation, chronologie et diffusion de ses principaux marqueurs." In Sur les traces de César. Militaria tardo-républicains en contexte gaulois. Actes de la table ronde de Glux-en-Glenne du 17 octobre 2002, ed. M. Poux, 299–432. Bibracte 14. Glux-en-Glenne: Bibracte, Centre archéologique européen.
- Principal, J., M. P. Camañes, and C. Padrós. 2015. "Un edifici singular al castellum romanorepublicà de Monteró 1 (Camarasa, la Noguera), i l'urbanisme complex d'un post avançat del nord-est de la Citerior." *RevArqPonent* 25: 309–25.
- Py, M. 2006. Les monnaies préaugustéennes de Lattes et la circulation monétaire protohistorique en Gaule méridionale. Lattara 19, no. 1. Lattes: Association pour le développement de l'archéologie en Languedoc-Roussillon.
- Quesada, F. 1997. El armamento ibérico. Estudio tipológico, geográfico, funcional, social y simbólico de las armas en la cultura Ibérica (siglos VI–I a.C.). Montagnac: Éditions Monique Mergoil.
- Quesada, F., F. Gómez, M. Molinos, and J. P. Bellón. 2015. "El armamento hallado en el campo de batalla de Las Albahacas-'Baecula.'" In La Segunda Guerra Púnica en la península ibérica. Baecula, arqueología de una batalla, ed. J. P. Bellón, A. Ruiz, M. Molinos, C. Rueda, and F. Gómez, 311–96. Jaén: Publicaciones de la Universidad de Jaén.
- Ramsey, J. T., ed. and transl. 2015. *Sallust*, Vol. 2, *Fragments of the Histories, Letters to Caesar*. Loeb Classical Library 522. Cambridge, MA: Harvard University Press.
- Reddé, M., and S. von Schnurbein. 2001. Alésia. Fouilles et recherches franco-allemandes sur les travaux militaires romains autour du Mont-Auxois: 1991–1997. Paris: De Boccard.
- Reid, J. H., and A. Nicholson. 2019. "Burnswark Hill: The opening shot of the Antonine reconquest of Scotland?" JRA 32: 459–77.
- Ribera, A., and M. Calvo 1995. "La primera evidencia arqueológica de la destrucción de *Valentia* por Pompeyo." JRA 8: 19–40.

- Ripollès, P. P. 2005. "El tesoro de denarios romanos de la calle Salvador (Valencia)." In *Tesoros monetarios de Valencia y su entorno,* ed. A. Ribera and. P. P. Ripollès, 43–60. Valencia: Ajuntament de Valencia.
- Romeo, F. 2021. "El sistema ofensivo y campo de batalla del entorno de la ciudad antigua del cabezo de Alcalá de Azaila (Teruel): Primeros resultados." *Gladius* 51: 67–89.
- Rost, A. 2007. "Characteristics of ancient battlefields: Battle of Varus (9 A.D.)." In *Fields of Conflict: Battlefield Archaeology from the Roman Empire to the Korean War*, ed. D. Scott, L. Babits, and C. Haecker, 50–57. Westport: Praeger Security.
- Ruiz Zapatero, G. 1985. Los Campos de Urnas del N.E. de la Península Ibérica. Madrid: Universidad Complutense de Madrid.
- Sacristán, J. D. 2011. "El urbanismo vacceo." Complutum 22, no. 2: 185-222.
- Sala, F., and J. Moratalla, eds. 2014. *Las guerras civiles romanas en Hispania. Una revisión histórica desde la Contestania*. Alicante: Universidad de Alicante.
- Sala, F., J. Moratalla, and L. Abad 2014. "Los fortines de la costa septentrional alicantina: una red de vigilancia de la navegación." In Las guerras civiles romanas en Hispania. Una revisión histórica desde la Contestania, ed. F. Sala and J. Moratalla, 79–89. Alicante: Universidad de Alicante.
- Salinas, M. 2014a. "Apuntes en torno a las Guerras Sertorianas: Evolución e impacto sobre el poblamiento y la ordenación territorial del valle del Ebro." *Espacio, Tiempo y Forma, Serie II, Historia Antigua,* 27: 15–53.
- Salinas, M., 2014b. "Reflexiones sobre la guerra de Sertorio en la Hispania Citerior y sus fuentes literarias." In Las guerras civiles romanas en Hispania. Una revisión histórica desde la Contestania, ed.
 F. Sala and J. Moratalla, 23–33. Alicante: Universidad de Alicante.
- Schulten, A. 1937. Las Guerras de 154–72 a. de J.C. Fontes Hispaniae Antiquae 4. Barcelona: Liberia Bosch.
- Schulten, A. 1949. Sertorio. Barcelona: Bosch, Casa Editorial.
- Spann, P. O. 1997. "The Lauro of the Sertorian War: Where was it?" Athenaeum 85, no. 2: 603-11.
- Stiebel, G. D. 1997. "...You were the word of war': A sling shot testimony from Israel." Journal of Roman Military Equipment Studies 8: 301-7.
- Stylow, A. 2005. "Fuentes epigráficas para la historia de la Hispania Ulterior en época republicana." In Julio César y Corduba. Tiempo y espacio en la campaña de Munda (49–45 a.C.), ed. J. F. Rodríguez, E. Melchor, and J. Mellado, 247–62. Cordoba: Universidad de Córdoba, Servicio de Publicaciones.

Ulbert, G. 1979. "Das Schwert und die eisernen Wurfgechosspitzen aus dem Grab von Es Soumâa." In Die Numider. Reiter und Könige nördlich der Sahara, ed. H. Horn and C. Ruger, 333–38. Bonn: Habelt.

- Ulbert, T. 1984. Cáceres el Viejo. Ein späterepublickanisches Legionslager in Spanisch-Extremadura. Madrider Beiträge 11. Mainz: Philipp von Zabern.
- Uroz Rodríguez, H., and J. Uroz Sáez 2014. "La *Libisosa* iberorromana, un contexto cerrado de y por – las guerras sertorianas." In *Las guerras civiles romanas en Hispania. Una revisión histórica desde la Contestania*, ed. F. Sala and J. Moratalla, 199–215. Alicante: Universidad de Alicante.
- Villaronga, L., and J. Benages 2011. Ancient Coinage of the Iberian Peninsula. Barcelona: Institut d'Estudis Catalans.
- Völling, T. 1997. "Römische Militaria in Griechenland: Ein Überblick." Journal of Roman Military Equipment Studies 8: 91–103.
- Wild, J. P. 1970, "Button-and-loop fasteners in the Roman provinces." Britannia 1: 137-55.